

## WELCOME TO OUR VIRTUAL OPEN HOUSE


AEP Ohio representitives invite you to attend this open house to learn more. We welcome your feedback via telephone and email as we strive to make informed decisions.



## **HOW THE SYSTEM WORKS**

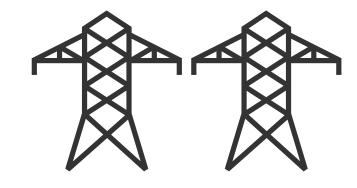
#### **LOCAL TRANSMISSION** >>

### HIGH VOLTAGE



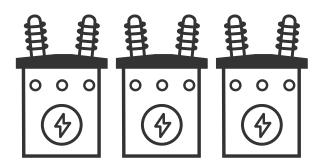
#### 1) GENERATION STATIONS

Utilities produce electricity at coal, natural gas, nuclear, wind and hydro-electric power stations and then transports it long distances over transmission lines.



#### 2) EHV TRANSMISSION

Extra High Voltage (EHV) electric transmission lines are generally 345 kilovolt (kV), 138 kV, and 69 kV on AEP Ohio' system.



#### 3) SUBSTATIONS

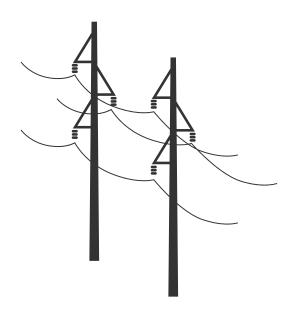
Substations direct the flow of electricity and either decrease or increase voltage levels for transport.



# AEP Company

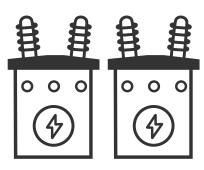
## **HOW THE SYSTEM WORKS**

## **LOCAL TRANSMISSION**



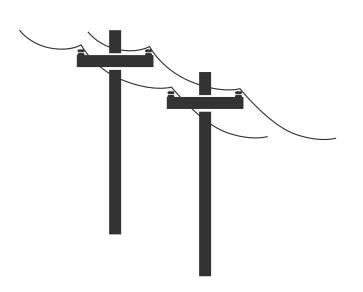
#### 4) LOCAL TRANSMISSION

AEP Ohio typically uses transmission lines to move power shorter distances - for example, to different parts of a city or county.



#### **5) SUBSTATION**

Substations transform 69 kV and 138 kV electricity into lower distribution level voltages such as 34.5 kV, 12 kV, or 7.2 kV.



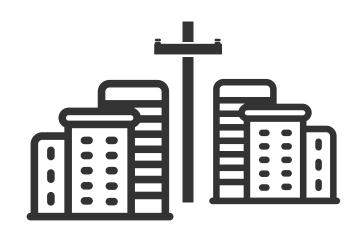
#### **6) PRIMARY DISTRIBUTION**

These main lines (also called circuits) connect substations to large parts of the community.




## **HOW THE SYSTEM WORKS**

## **DISTRIBUTION**



#### 7) LATERAL DISTRIBUTION

These smaller capacity lines deliver electricity to neighborhoods and other smaller groups of customers.



#### 8) INDIVIDUAL SERVICE

Smaller transformers step down voltage to levels customers can use 120/240 volts is typical for an individual residence.

TO USE AN ANALOGY, ELECTRIC

TRANSMISSION IS SIMILAR TO OUR

NATIONAL ROAD SYSTEM. THREE KINDS

OF POWER LINES EXIST BETWEEN POWER

PLANTS AND HOMES AND BUSINESSES:

- Extra-high Voltage (EHV) lines are like electrical interstate highways.
- High-voltage local transmission lines are like four-lane roads.
- Distribution lines are like two-lane roads that eventually connect to your driveway.



## PROJECT NEED & BENEFITS

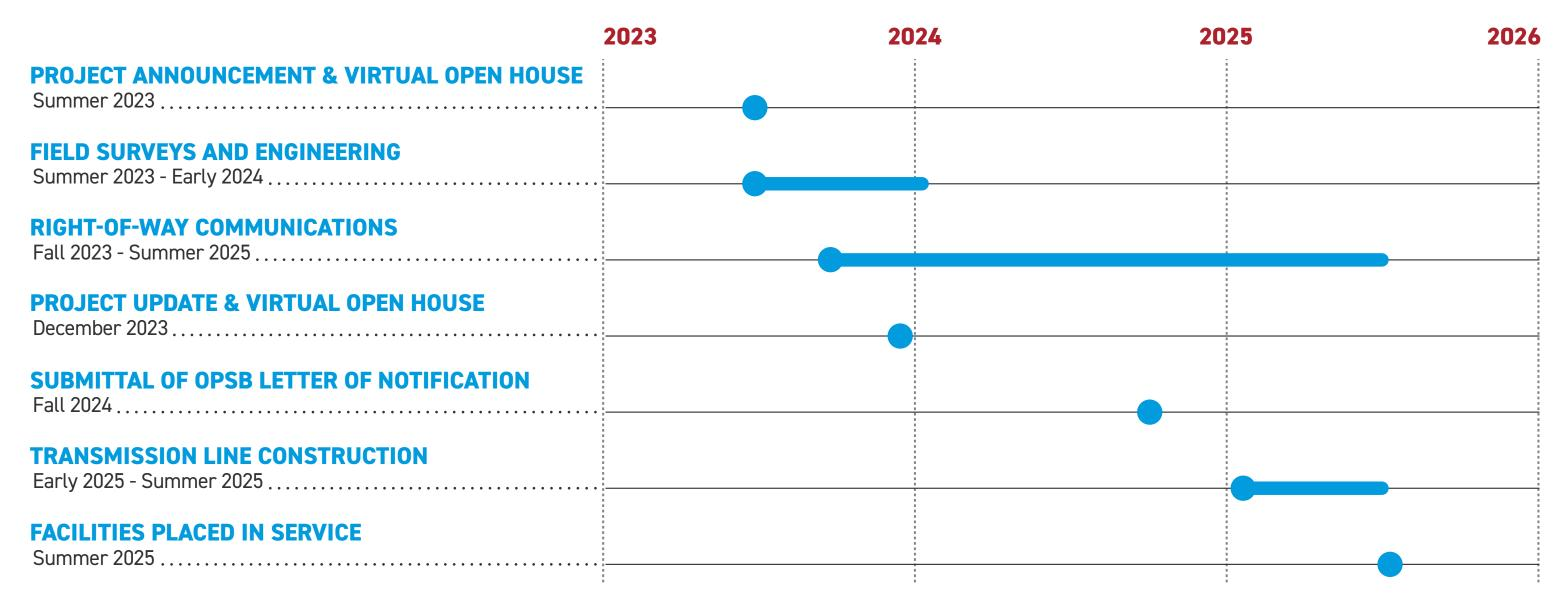
### WHY IS THE PROJECT IMPORTANT TO OUR COMMUNITY?

### STRENGTHEN THE GRID

Adding electric transmission facilities provide an additional power source to supply electricity to a customer facility and help meet the area's growing electrical load demand.

# AEP Company

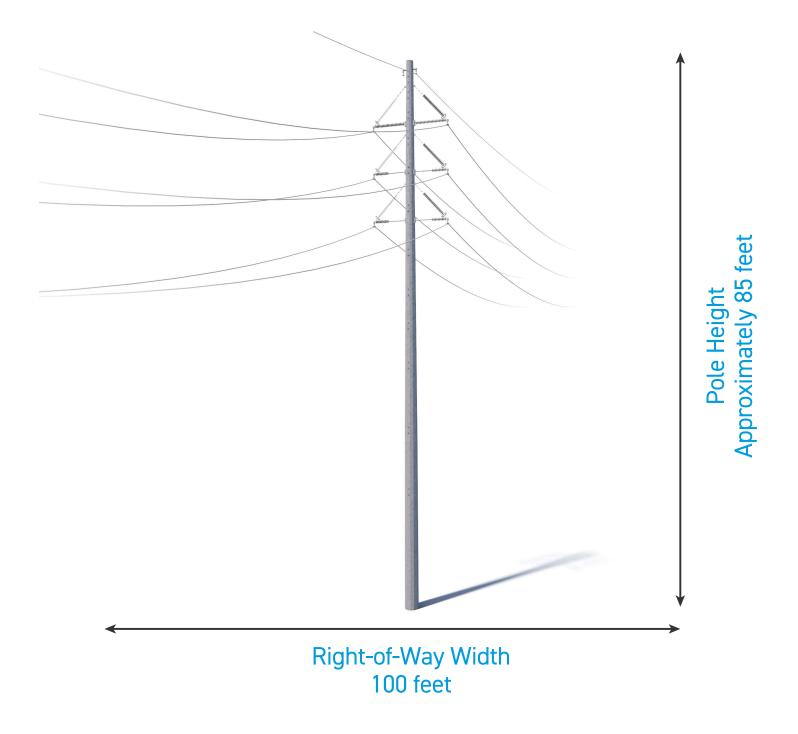
## PROJECT SCHEDULE



\*Timeline subject to change.



# PROPOSED STRUCTURES



The project involves the use of single steel poles.

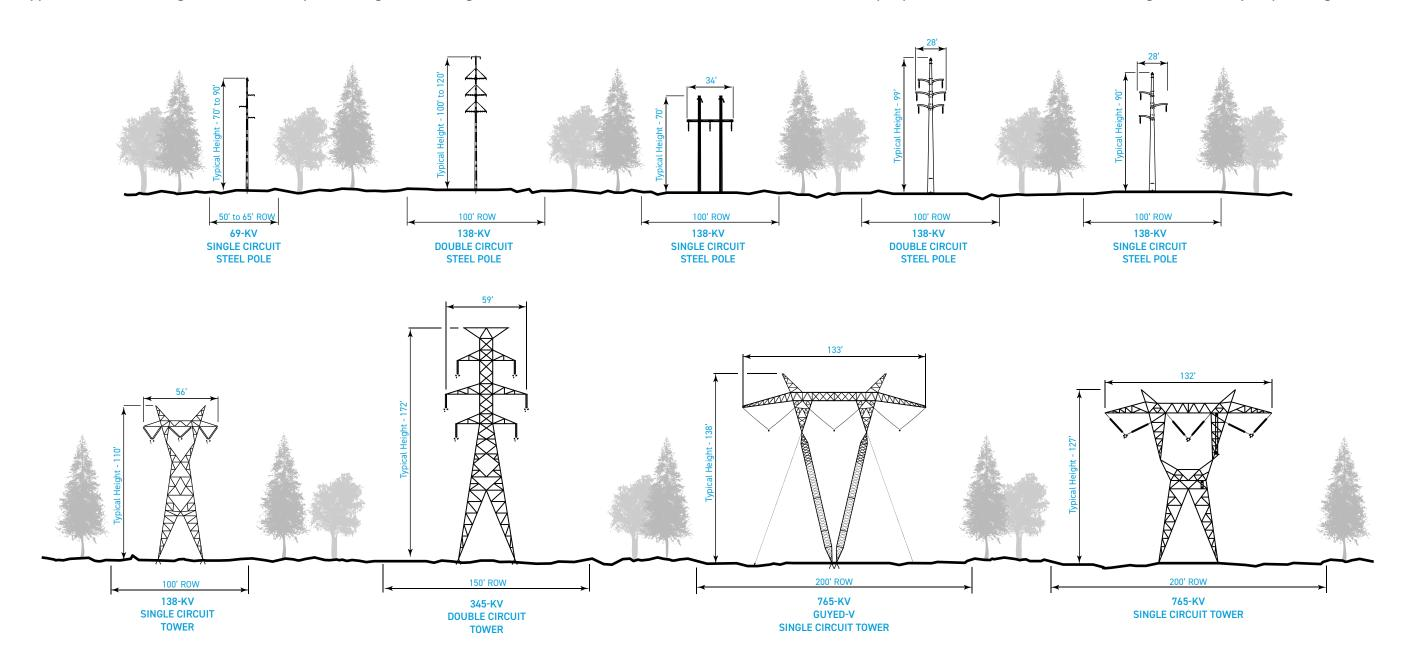
Pole Height: 85 feet

Right-of-Way Width: 100 feet

\*Exact structure, height and right-of-way requirements may vary.

# STRUCTURE COMPARISON

Typical structure heights are based upon voltage and configuration. Structures are not to scale but are shown in proportion to each other. Actual heights will vary depending on terrain.





# AEP OHIO HAS TWO KEY PHILOSOPHIES THAT PERTAIN TO POWER LINE RIGHTS-OF-WAY:



Routes should cause the least possible disturbance to people and the environment.



Property owners should be fairly compensated for any land rights that must be acquired.



AEP Ohio studies the land and, wherever possible, proposes routes that reduce impacts on property owners. AEP Ohio reaches out to landowners in the following ways:

#### TO GAIN RIGHT-OF-ENTRY TO BEGIN:

- Environmental assessments
- Appraisal work
- Land surveying, soil boring and below grade study
- Cultural and historic resource reviews

#### TO SECURE RIGHT-OF-WAY AND COMMUNICATE:

- Landowner compensation
- Terms and conditions of easement
- Width of the right-of-way

#### TO OUTLINE AEP OHIO' CONSTRUCTION PROCESS WITH A SPECIFIC FOCUS ON:

- Property restoration
- Damage mitigation as appropriate



## FIELD ACTIVITIES




#### **GROUND PENETRATING RADAR**

Ground Penetrating Radar (GPR) helps identify the location of underground utilities. A device that looks similar to a lawnmower, and is nondestructive to the soil, uses radio frequencies to detect objects below the ground's surface. Maps and images are created from the data.




#### **HYDRO EXCAVATION**

Crews use hydro excavation (hydrovac) in areas where many underground utilities are located near each other. This process involves using pressurized water to break down soil to expose underground utilities. Afterward, crews backfill the area. The process helps prevent damage to underground infrastructure while gathering important information.



#### **HELICOPTER**

Challenging terrain or other restrictions/obstructions can make accessing certain parts of a project area difficult. In these locations, crews use helicopters to install structures, string conductors, per form line work and maintain electric facilities. Company representatives work with local media out lets to communicate these activities to the public.



#### **LIDAR**

LiDAR (Light Detection and Ranging) uses laser pulses to measure the distance of an object to the source. The data points result in digital 3D maps for accurate design and engineering. LiDAR surveying crews use mobile (car or aerial vehicle) or static (tripod) equipment.



## FIELD ACTIVITIES



#### **SOIL BORINGS**

Field crews use a drill to bring up soil samples and then backfill the holes. Testing the core samples helps determine soil conditions in the area. Soil conditions and types can affect structure location and foundation design.



#### **ENVIRONMENTAL SURVEY**

Surveyors collect information about the habitats and physical attributes of the project area. They also look for ecological concerns like wetlands, flood plains and forests. This process can help protect endangered species, such as the Indiana Bat and American Burying Beetle.



#### **CULTURAL RESOURCE SURVEY**

Field crews walk the area and conduct multiple excavation tests to identify historical and archaeo logical artifacts. Landowners also provide information about their property to survey crews.



#### **UNMANNED AERIAL VEHICLES (DRONES)**

Unmanned aerial vehicles (UAVs), or drones, perform aerial inspections and safely gather data and detailed images of electric facilities. Company employees and vendors comply with all commercial Federal Aviation Administration (FAA) guidelines. Company representatives work with local media outlets to communicate these activities to the public.



## FIELD ACTIVITIES



#### **STAKING**

- Field crews use staking to mark the project area, identify utility equipment and pinpoint future structure locations. This process essentially transfers engineering and construction plans to the field.
- Right-of-way crews use staking to identify parcel boundaries, easement boundaries and other utility locations within the company's rights-of-way.
- Environmental crews use staking to identify wetlands or other environmentally sensitive areas.



#### FIELD SURVEY

- Field survey crews help determine an appropriate route for a new transmission line by identifying constraints within the project area.
- Engineers conduct extensive studies of the terrain and soil to determine what types of structures and foundations are most suitable. They also gather information to create digital 3D maps of the project area to help engineer and design the project.



## **VEGETATION MANAGEMENT**



#### WHAT IS VEGETATION MANAGEMENT?

The practice of controlling the growth of trees and other woody stemmed vegetation in line corridors and around substations, while maintaining respect for the environment.


#### WHY IS IT DONE?



To minimize power outages caused by trees and other plants coming into contact with power lines.

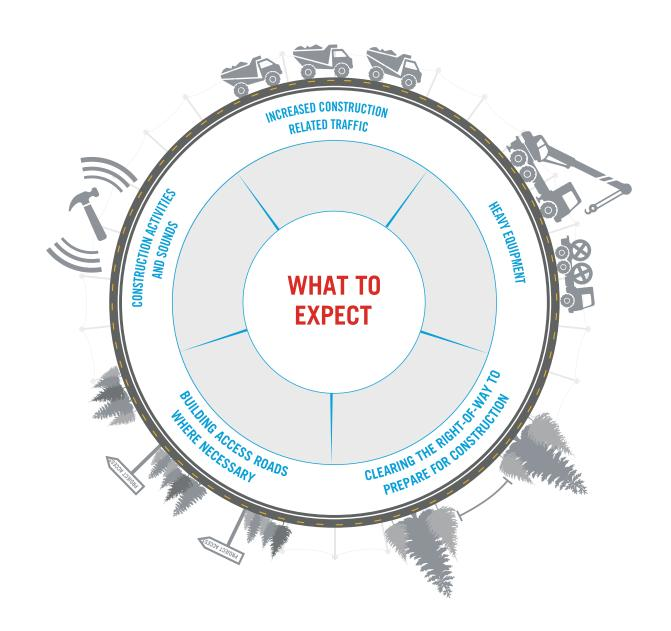
# THE GOALS OF AEP OHIO'S VEGETATION MANAGEMENT PROGRAM ARE TO:

- Protect our system and minimize outages
- Minimize any adverse environmental impacts
- Ensure compliance with all applicable laws and regulations
- Perform our work as safely as possible
- · Maintain a positive relationship with land owners and the public





## **CONSTRUCTION PROCESS**



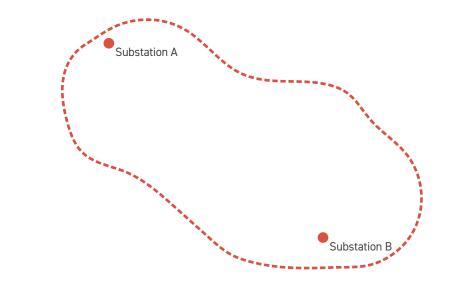
AEP Ohio understands the work related to transmission grid improvements can sometimes be an inconvenience. That's why we make every effort during the construction process to be respectful of the environment and our neighbors, while safely working to ensure reliable electric service.

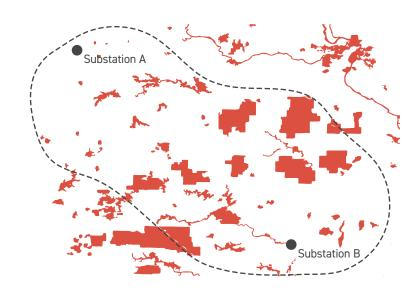
AEP Ohio plans to work with individual property owners throughout the construction process. Team members will provide details of upcoming work and listen to customer feedback on how we can lessen the impact of our work. In the event damages should occur during the construction process, we will work to restore property as close to its original state as possible.



## **ROUTING PROCESS**

AEP Ohio implements a comprehensive siting process that takes land use, the environment, public input and engineering guidelines into account to develop a transmission line route. The information below illustrates each stage of the routing process.





#### 1) STUDY AREA

AEP Ohio develops a study area for the project that incorporates both end points of the power line and the area between.

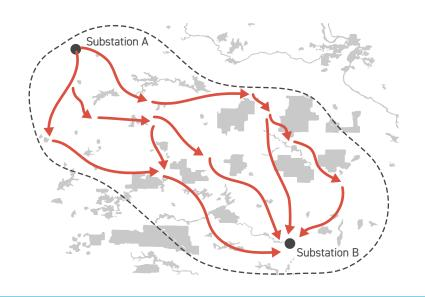
#### 2) DATA GATHERING

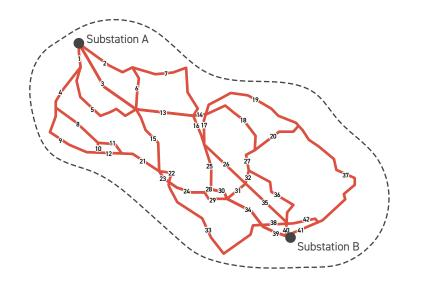
Data is gathered for the defined study area including environmental, land use, historic and cultural resources, existing infrastructure and sensitive areas.

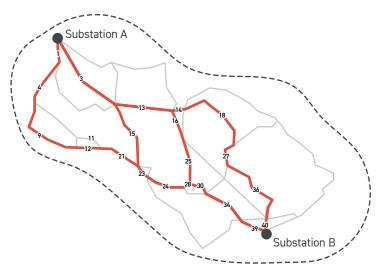




## **ROUTING PROCESS**







#### 3) CONCEPTUAL ROUTES

The routing team uses this information to develop conceptual routes adhering to a series of general routing and technical guidelines.

#### 4) STUDY SEGMENTS

Conceptual routes are broken up into study segments. Where two or more potential study segments intersect, a node is created, and between two nodes, a link is formed. Together, the network formed by these links is referred to as potential study segments.

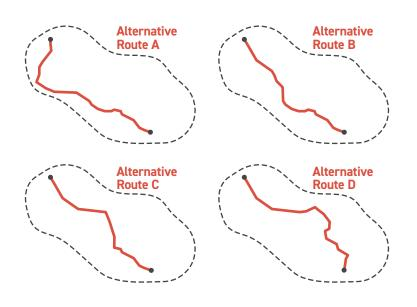
#### 5) REFINED STUDY SEGMENTS

As more information is gathered, the study segments are refined. Some study segments are eliminated or modified, leaving the refined study segments for further consideration.



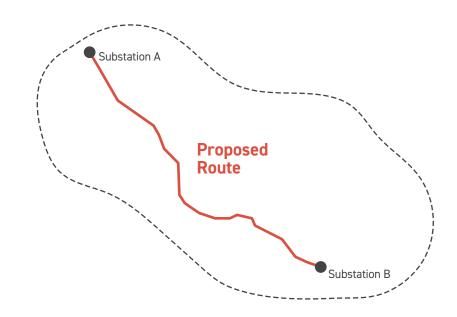


# **ROUTING PROCESS**



#### **6) ALTERNATIVE ROUTES**

After public input is gathered, study segments are further refined and evaluated. The most suitable segments are selected and assembled into alternative route options.



#### 7) PROPOSED ROUTE

Alternative routes are assessed and a proposed route is chosen. The proposed route minimizes impact to the community and environment, while considering cost, line length and design requirements.



## **THANK YOU!**

Thank you for visiting the project virtual open house. For more information and project updates please visit the project website, or contact us with any additional questions.



REPLAY
OPEN HOUSE



DOWNLOAD SLIDE DECK



**CONTACT US** 



VISIT PROJECT WEBSITE